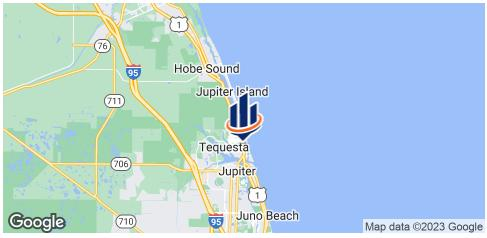


### Property Summary





#### **OFFERING SUMMARY**

Sale Price: \$575,000

Lot Size: 0.22± Acres

Year Built: 1953

Building Size: 1,200± SF

Zoning: C2 (community commercial district)

#### PROPERTY OVERVIEW

 $1,200\pm$  SF freestanding retail building with direct frontage on U.S. Highway One. Great exposure with easy access. This building is located on the east side of U.S. Highway One, just south of Village Blvd in Tequesta. Possible redevelopment opportunity for retail, office, medical or restaurant.

Located two parcels to the north, is the future home of Pelican Square, a mixed-use development to include  $6,500\pm$  SF of office space and 19 residential units. The new 4-story,  $15,296\pm$  SF Austrade Office Building, is currently under construction two parcels to the south.

For more informatin about these developments, please visit https://bit.ly/2nRTnpA.

#### **LOCATION OVERVIEW**

This freestanding retail building is located on the east side of U.S. Highway One, just south of Village Blvd in Tequesta.

#### **DEMOGRAPHICS**

	1 MILE	3 MILES	5 MILES
Total Households	1,809	11,750	27,514
Total Population	3,859	28,680	65,583
Avorago III Incomo	¢0º 567	¢102 00E	¢103 EQ0


# Exterior Photo



#### Interior Photos








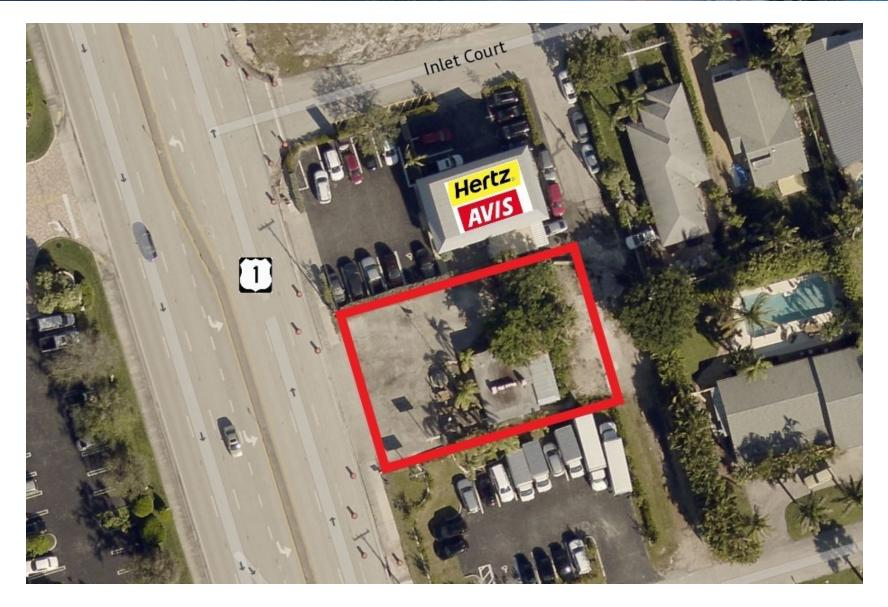


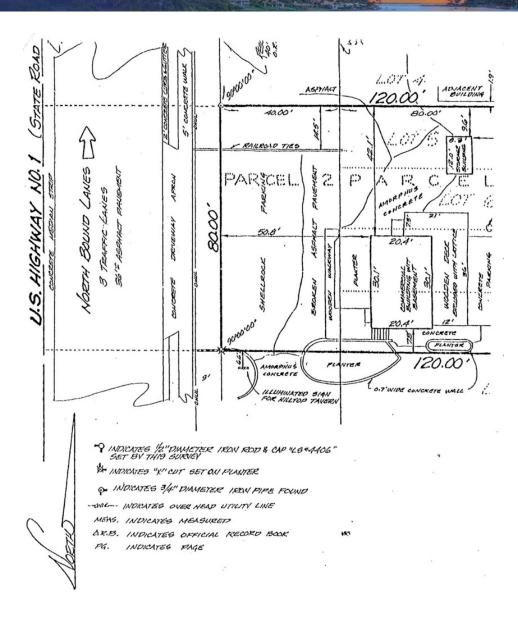
## Interior Photos





## Parcel Outline

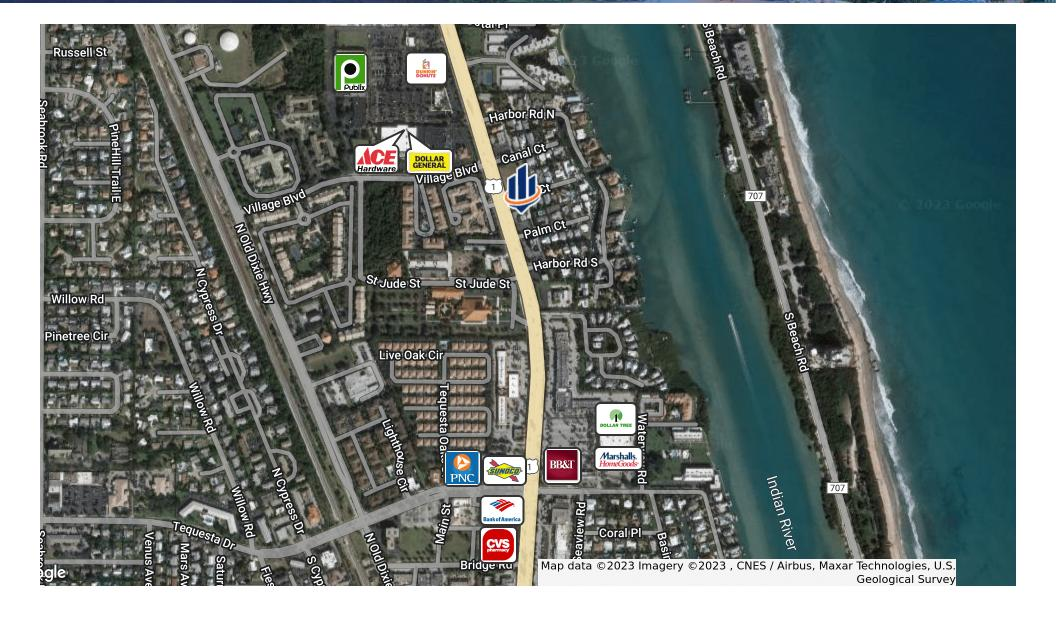




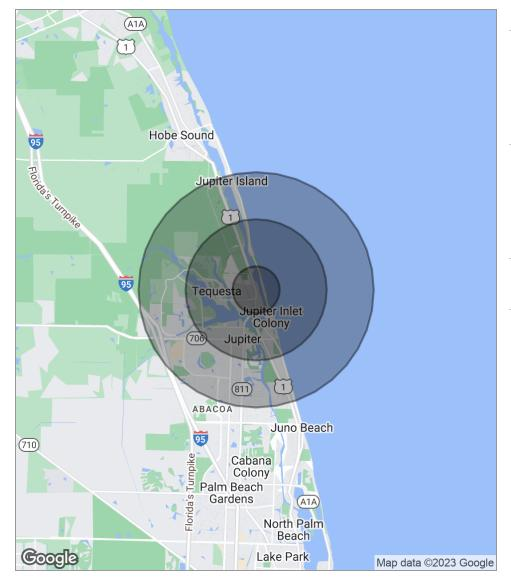
# Aerial Map



### Retailer Map



## Demographics Map



POPULATION	1 MILE	3 MILES	5 MILES
Total population	3,859	28,680	65,583
Median age	50.8	46.2	45.9
Median age (Male)	50.0	45.6	45.6
Median age (Female)	51.0	46.1	45.9
HOUSEHOLDS & INCOME	1 MILE	3 MILES	5 MILES
Total households	1,809	11,750	27,514
# of persons per HH	2.1	2.4	2.4
Average HH income	\$98,567	\$102,885	\$103,589
Average house value	\$651,401	\$438,819	\$450,944
ETHNICITY (%)	1 MILE	3 MILES	5 MILES
Hispanic	4.2%	17.4%	13.2%
RACE (%)			
White	93.7%	88.2%	90.0%
Black	2.3%	2.4%	2.6%
Asian	1.3%	1.4%	1.7%
Hawaiian	0.0%	0.0%	0.0%
American Indian	0.0%	0.1%	0.2%
Other	0.3%	6.5%	4.2%

<sup>\*</sup> Demographic data derived from 2020 ACS - US Census



810 Saturn Street, Suite 24 Unit B Jupiter, FL 33477 561.346.2310